# Appendix 8 – Employment sites

Site	Site Name/Address	Ward	Gross Area	Proposed	Assessment Outcome
Ref			(ha)	Use	
045	Hutton Industrial Estate, Wash Road, Hutton	Hutton North	10.84	Employment	Proposed draft allocation - Existing 2005 allocation
079C	Land adjacent to Ingatestone by-pass (part bounded by Roman Road)	Ingatestone, Fryerning & Mountnessing	2.06	Employment	Proposed draft allocation - New site
101A	Brentwood Enterprise Park (Former M25 Works Site at A127/M25 junction 29)	Warley	35.47	Employment	Proposed draft allocation - New site
101C	Codham Hall Farm	Warley	9.62	Employment	Proposed draft allocation - Existing employment site not previously identified
101D	Codham Hall Farm	Warley	8.01	Landscaping Area	Proposed draft allocation - Landscaping associated with site 101C
108	Old Pump Works, Great Warley Street	Warley	0.79	Employment	Proposed draft allocation - Existing employment site not previously identified
111	Upminster Trading Park	Warley	2.63	Employment	Proposed draft allocation - Existing employment site not previously identified
112A	Childerditch Industrial Estate	Warley	11.25	Employment	Proposed draft allocation - Existing 2005 allocation
112D	Childerditch Industrial Estate	Warley	2.34	Employment	Proposed draft allocation - New site
112E	Childerditch Industrial Estate	Warley	7.05	Employment	Proposed draft allocation - New site
113A	Hallsford Bridge Industrial Estate	Tipps Cross	2.81	Employment	Proposed draft allocation - Existing 2005 allocation
113B	Hallsford Bridge Industrial Estate	Tipps Cross	0.59	Employment	Proposed draft allocation - Existing 2005 allocation

Site Ref	Site Name/Address	Ward	Gross Area (ha)	Proposed Use	Assessment Outcome
114B	Hubert Road Industrial Estate, Brentwood	Brentwood West	3.78	Employment	Proposed draft allocation - Existing 2005 allocation
115A	Brook Street Employment Area	South Weald	0.58	Employment	Proposed draft allocation - Existing 2005 allocation
115B	Brook Street Employment Area	South Weald	0.67	Employment	Proposed draft allocation - Existing 2005 allocation
116	Warley Hill Business Park	Warley	3.22	Employment	Proposed draft allocation - Existing 2005 allocation
118	BT Centre	Brentwood West	3.59	Employment	Proposed draft allocation - Existing 2005 allocation
119	OCE offices, Chatham Way, Brentwood	Brentwood South	0.45	Employment	Proposed draft allocation - Existing 2005 allocation
121	Mellon House, Berkley House and 1-28 Moores Place, Brentwood	Brentwood South	0.35	Employment	Proposed draft allocation - Existing 2005 allocation
121	Mellon House, Berkley House and 1-28 Moores Place, Brentwood	Brentwood South		Employment	Proposed draft allocation - Existing 2005 allocation
127	Land at M25 Junction 28, Brook Street, Brentwood	South Weald	1.17	Employment	Discounted - Green Belt impact
175A	Land at M25 J28, Brook Street, Brentwood (including existing buildings), and surrouding land	South Weald	0.84	Employment	Discounted - Green Belt impact
175B	Land at M25, J28, Brook Street, Brentwood (including existing buildings), and surrounding land	South Weald	19.57	Mixed Use	Discounted - Green Belt Impact
177	Land at Wash Road, south of Lower Road, Hutton	Hutton North	10.54	Employment	Discounted - Flood zone 3
187	Land south of East Horndon Hall	Herongate, Ingrave & West Horndon	8.7	Employment	Proposed draft allocation - New site
221	Crown Corner Country Store, Ongar Road, Kelvedon Hatch	Brizes & Doddinghurst	0.77	Employment	Discounted - Green Belt Impact

Site	Site Name/Address	Ward	Gross Area	Proposed	Assessment Outcome
Ref			(ha)	Use	
228	Perri site, Warley Street, Warley	Warley	5.36	Employment	Proposed draft allocation - Existing employment site not previously identified
312	Land east of Nags Head Lane Sewage Treatment Works, Brentwood	South Weald	3.39	Employment	Discounted - Green Belt impact

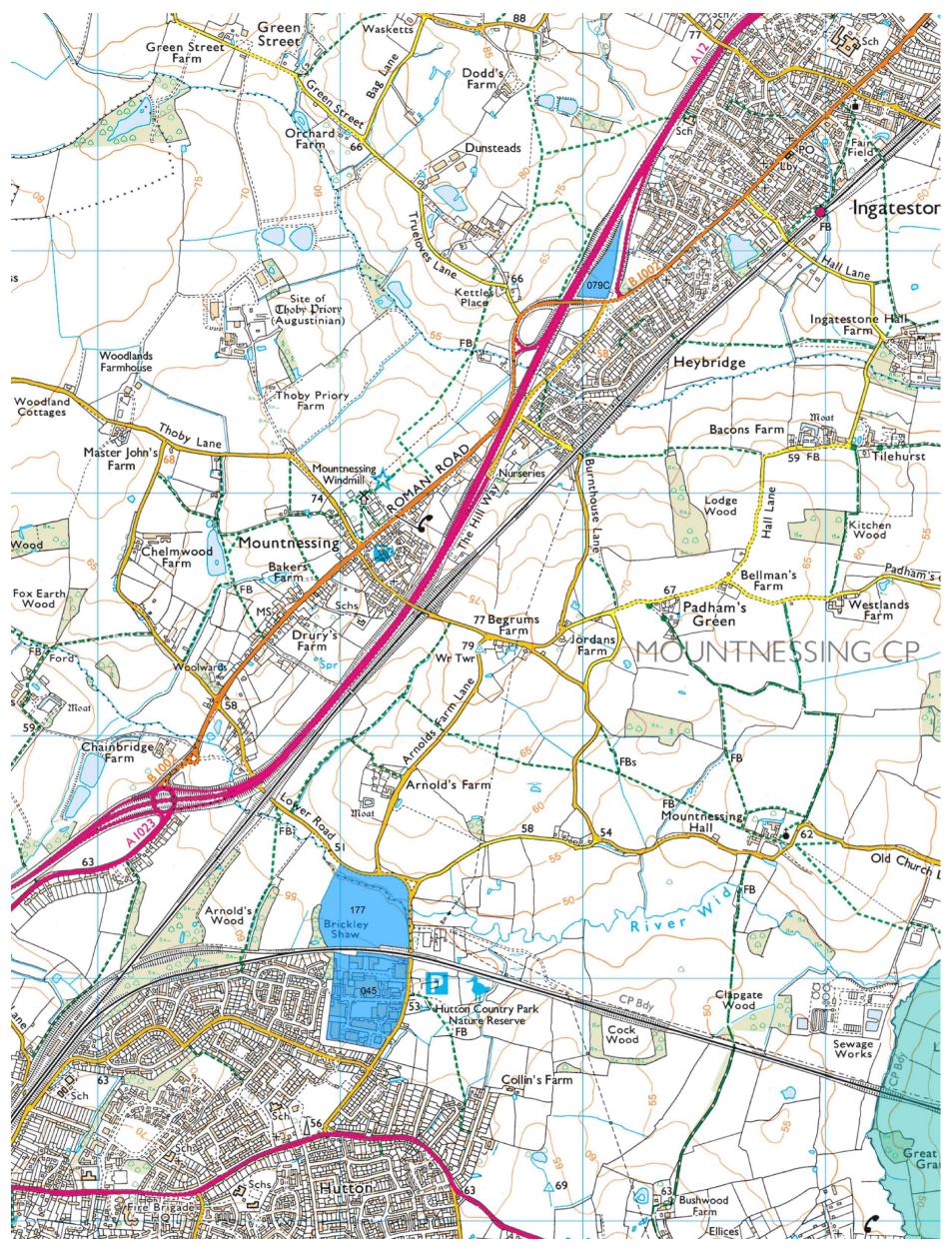
### Map 1 – Employment Sites (Brentwood)



4

 $\ensuremath{\mathbb{C}}$  Crown copyright and database rights 2017 Ordnance Survey 100018309

## Map 2 – Employment sites (Hutton and Ingatestone)



 $\ensuremath{\textcircled{\text{C}}}$  Crown copyright and database rights 2017 Ordnance Survey 100018309

5

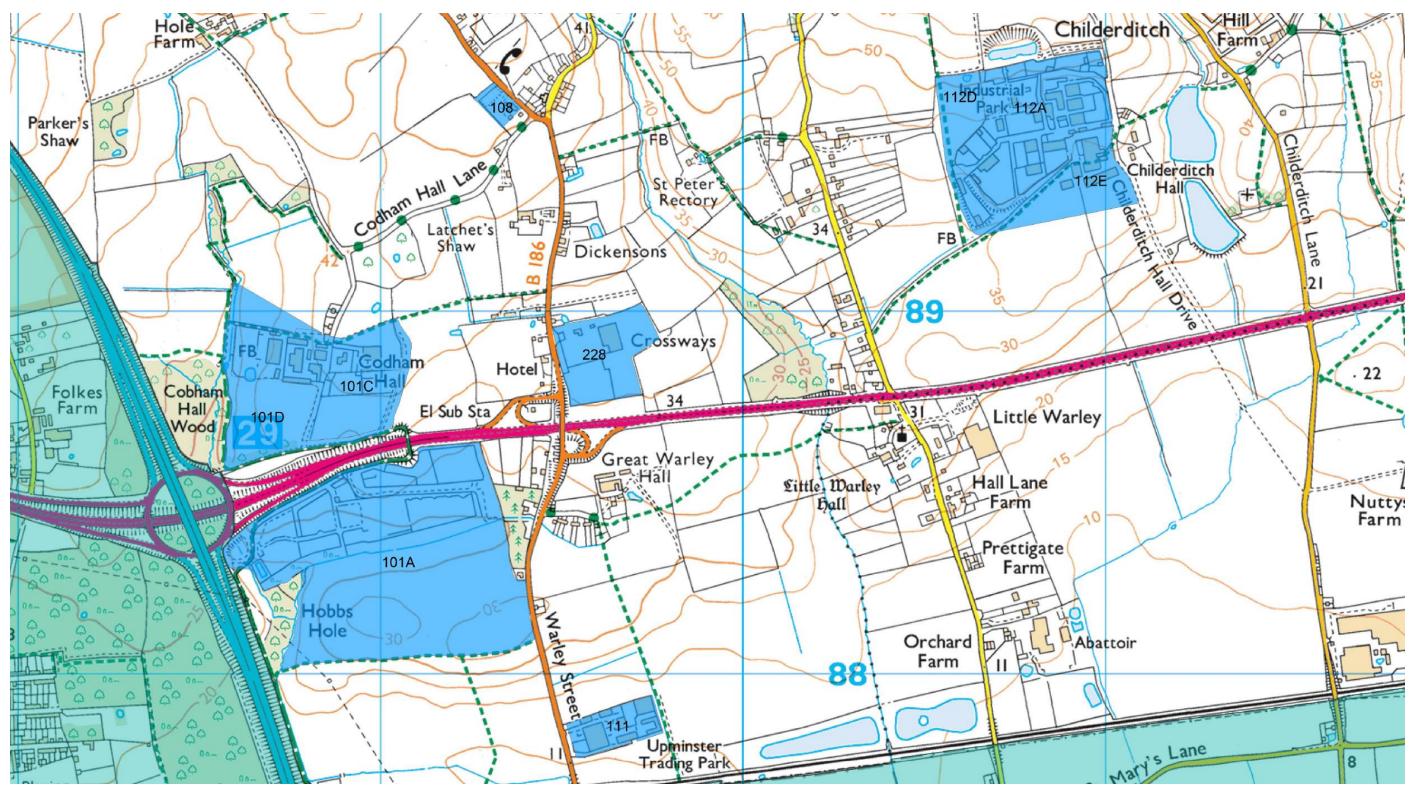
# Map 3 – Employment sites (Northern villages)



© Crown copyright and database rights 2017 Ordnance Survey 100018309

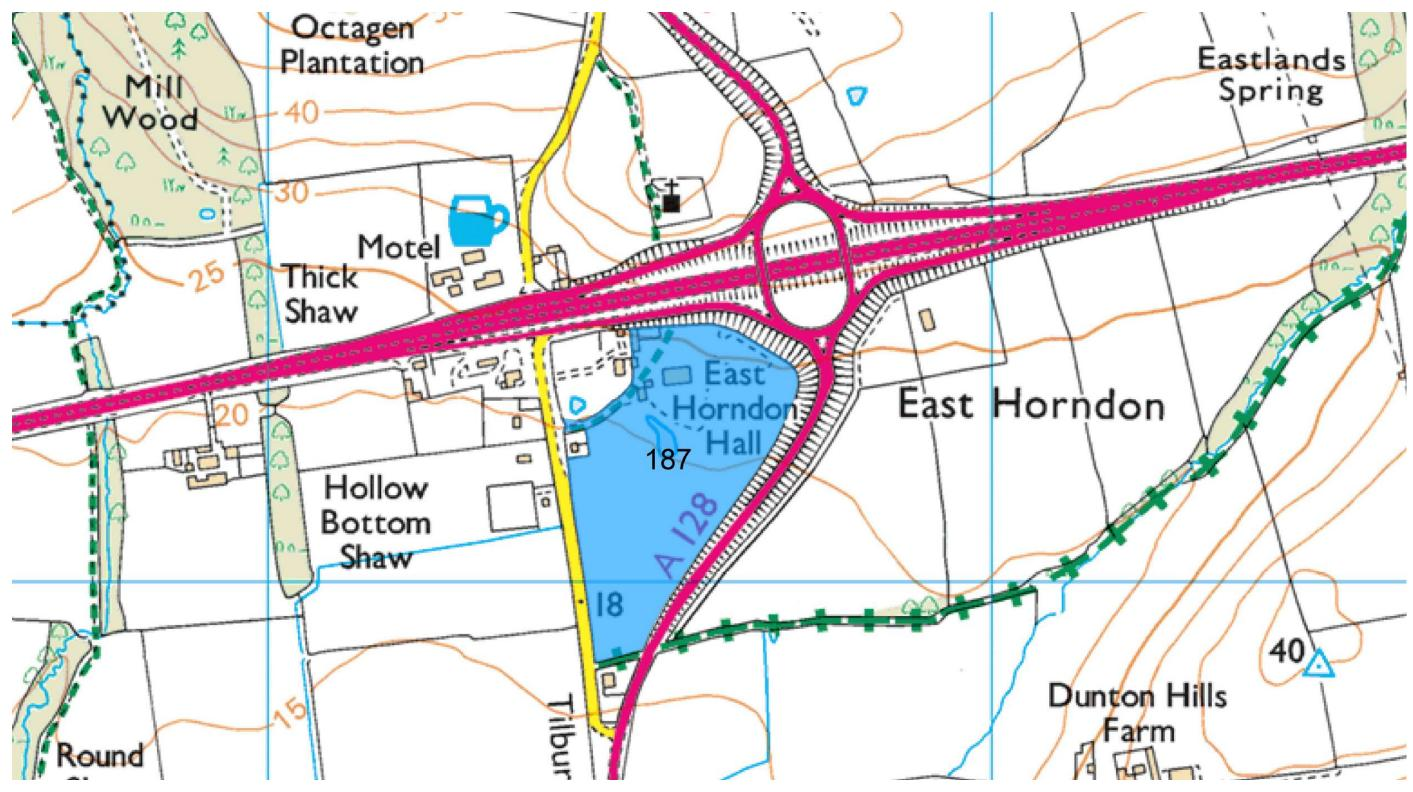
6

### Map 4 – Employment Sites (Warley)



© Crown copyright and database rights 2017 Ordnance Survey 100018309

Map 5 – Employment Sites (West Horndon)



© Crown copyright and database rights 2017 Ordnance Survey 100018309